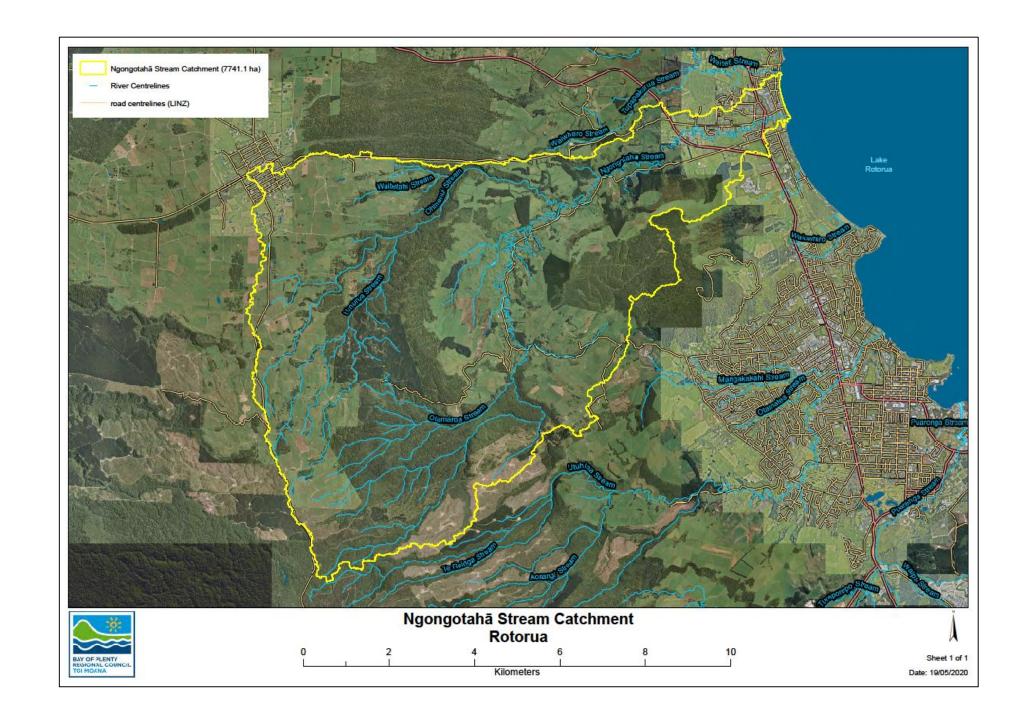


Ngongotahā Flood Recovery





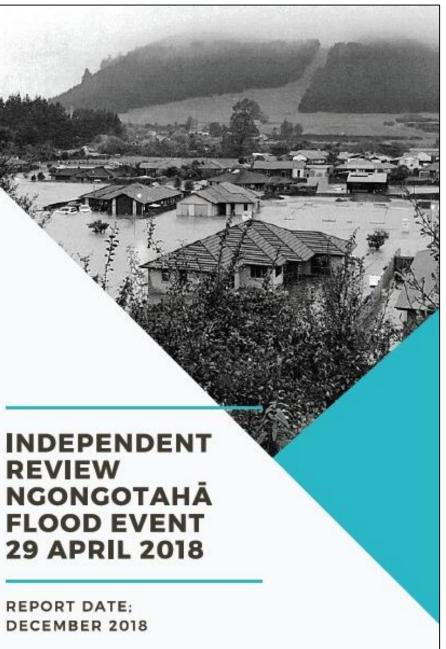




29 April 2018







Independent Review launched June 2018

• Report received Dec 2018

• 24 Recommendations



Ngongotahā Flood Review Action Plan

A Joint Plan between Rotorua Lakes Council & Bay of Plenty Regional Council July 2019







BAY OF PLENTY REGIONAL COUNCIL TOI MOANA

Group Steering Project

Stream Repairs & Maintenance Engineering Modelling & Options RMA Planning & Consents Civil Defence & Readiness Upper Catchment Roles & Responsibilities

Community Reference Group

Ngongotahā Community Reference Group Members

Top Row:

- Lyall Thurston
- Joe Edwards
- Shirley Trumper

Middle Row

- Heather Brake
- Simon Short
- Elliot Pollard
- Guy Ngatai

Bottom Row:

- Keith Garratt
- Te Poari Newton
- Sarah Thomson























Stream Repairs & Maintenance



 • 75 highest priority sites addressed.

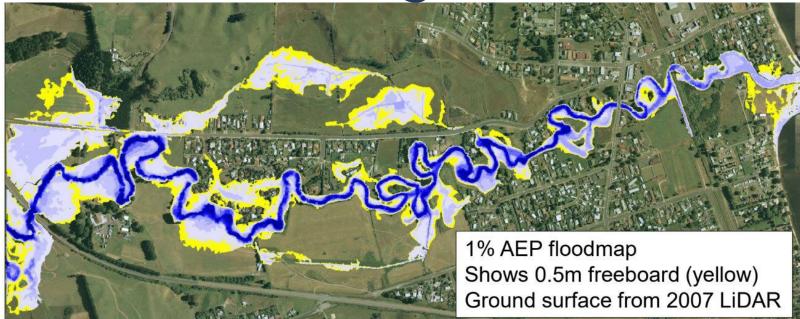
• 4800 tonnes of rock armouring.

• 6000 native plants planted.

ż

Engineering & Modelling

- Shortlisted options confirmed with the community.
- The analysis of options is underway.
- Focus for 2020 is to confirm mitigation/s and secure funding.





Roles & Responsibilities/RMA

- MOU signed between both Councils
- Consents Referral Protocol.
- Stream Maintenance Plan.
- Improved communication.
- Focus for 2020 will be to review relevant plans & update as necessary.



Civil Defence & Readiness

- Inter-Agency Evacuation Plan complete.
- Community Outreach session held.
- 272 homes visited.
- Focus for 2020 development of Community Response Plans.







Upper Catchment





- 99 sites for priority tree removal identified - 30 addressed.
- 19 priority Detainment Bund sites identified.
- Focus for 2020 further tree removal and construction of Detainment Bunds.